Small. But mighty. graechen.ch

of your time here. Make the best



St. Niklaus



20.07. und 03.08. Flanier Abund 11. - 13.08. **Beach-Event** 02./03.09. Schwingfest ^{01.10.} Kreidenfestival

GRÄCHEN St. Niklaus Erlebnisbank_

Fle	etschhorn 3993 m	Lagginhorn 4010 m	Weissmies 4017 m		Platthorn 3134 m
	ALC: N			Company Charles	
	1 year	TENIA T	2 7 L M	Distelhorn 2830 m Wannihorn	Gabelhorn 3134 m Seetal-Bergsta 2864 m
10 3	in the second	Eisten		Saas Fee Wallington Saas Fee 2423 m 546	
a so i	1.	X	Chleini Furgge 2266 m	22a 22b Heidnisch	2732 m• 8 3 e Tossu
		42		42 2512 m 546 546 546 2210 m	3
			Representation of the second s		
	20		56 1 9 17		
	20				Wolfsbord
	htschuggi 18 m	4b Bärgji 646 m	545 2 A Taa	4b Alpe Äbnet 13 545 10 Z'Seew × 4 2 10	<u>ि</u> 545
28 [*] Stalde	en 545	646 m	25 14	Riti Egga 10 25	
	15	15	545	545 C	41 - 544 Grächen 1617 m
				Titter 21b	41
				Grienubrunnu 21a	
				Image: Control of the second	
Visp	Kalpetrar 0	3			Kanadi Calabarati
5	Embd		Contraction of the second s	543 Embd, Moosalp	and High Y Hunting

Hiking trails in and around Grächen			
N°	Name Duration in h	n/min	
21	Grächen – Niedergrächen	0.20	
26	Grächen – Niedergrächen – Greechbiel	0.30	
29	Grächen – Chäschermatten – Gille – Niedergrächen	0.40	
10	Grächen – Gasenried – Schalbettu	0.55	
25	Grächen – Gobe – Bärgji	1.00	
14	Grächen – Egga – Bärgji – Hohtschuggi	1.00	
13	Grächen – Z'Seew – Riti – Bärgji	1.10	
15	Grächen – Bina – Hohtschuggi	1.10	
<mark>21a</mark>	Niedergrächen – Grienubrunnu – Kalpetran	1.20	
<mark>21b</mark>	Grächen – Bina – Grienubrunnu – Kalpetran	1.40	
12	Grächen – Hannigalp	1.30	
27	Grächen – Stafel	1.10	
9	Hannigalp – Alpe Äbnet – Z'Seew – Grächen	1.30	
28	Hohtschuggi - Stalden	1.40	
1	Grächen – Gasenried – Grat	3.15	
3	Grächen – Lowizig – Heidnisch Tossu – Seetal	4.15	
4	Grächen – Gasenried – Plattja – Seetal	4.50	

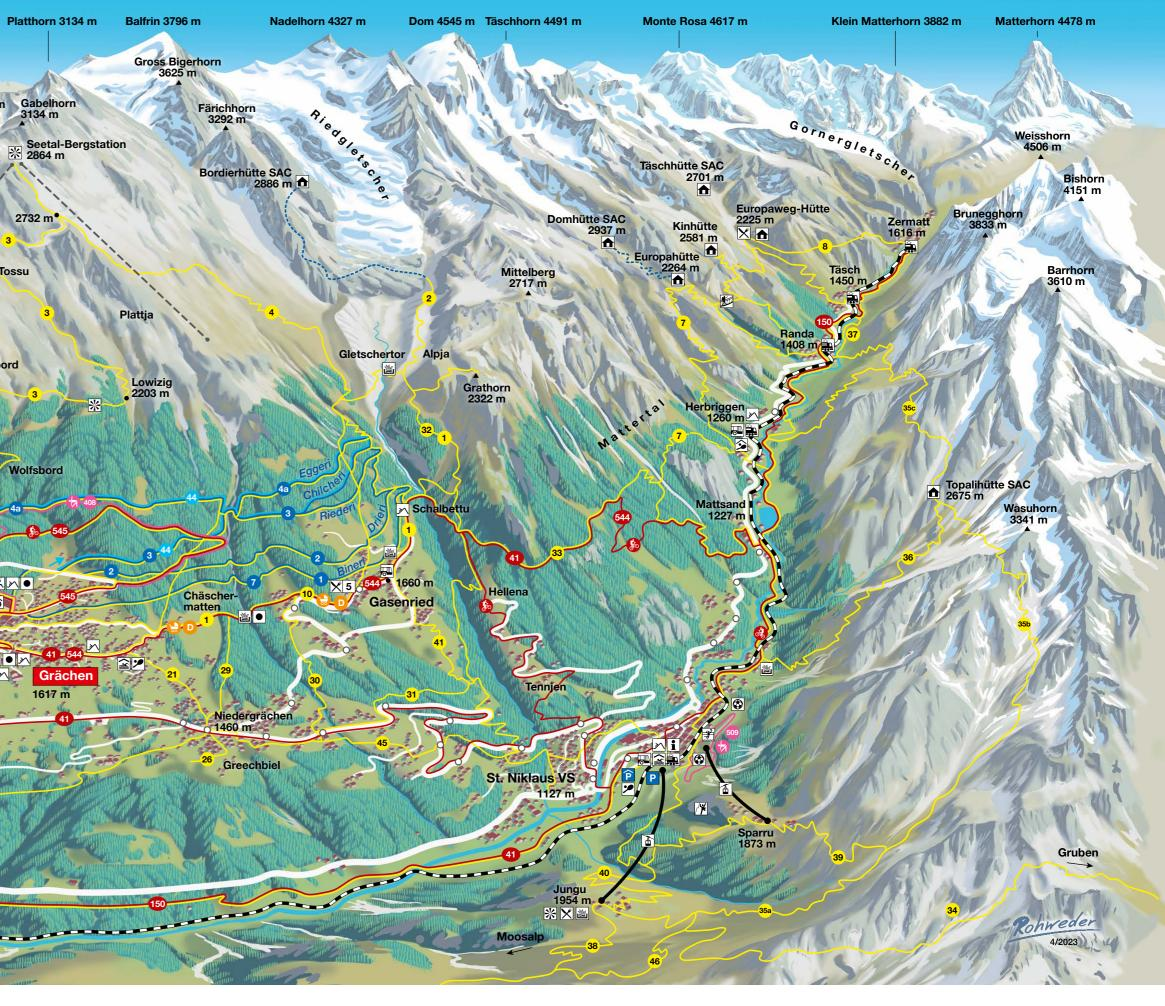
 8 Europaweg: Europahütte - Randa - Springelboden - Täschalp - Tufternalp - Zermatt (with an overnight stay at Europaweg hut, Täschhütte or Kinhütte) 2 Gröchen - Alpig - Bordierhütte 450 	7	New route Europaweg trail Grächen – Gasenried – Europahütte	7.00
2 Grächen – Alpia – Bordierhütte 4.50	8	Springelboden – Täschalp – Tufternalp – Zermatt (with an overnight stay at Europaweg hut,	8.00
	2	Grächen – Alpja – Bordierhütte	4.50

Hiking trails around Hannigalp

	···· · · · · · · · · · · · · · · · · ·	
N°	Name Duration in h	/ min
17	Hannigalp – Riti – Grächen	1.15
11	Hannigalp – Taa – Grächen	1.25
22b	Hannigalp – Furgge – Wannihorn	1.30
20	Hannigalp – Hohtschuggi – Grächen	1.55
18	Hannigalp – Stafel – Seetal	2.45
22a	Hannigalp – Furgge – Gratweg – Wannihorn	1.40
23	Hannigalp – Stafel – Chrüterubord – Grächen	2.00
5	Hannigalp – Tirbjiu – Eisten	3.00
6	Höhenweg Grächen – Hannigalp – Saas Fee	6.30

Hiking trails in St. Niklaus and region

N°	Name Duration in h /
30	Rittinen – Gasenried
31	Rittinen – Hellena – Gasenried
37	St. Niklaus – Mattsand – Randa – Täsch – Zermatt
<mark>35a</mark>	Alpenblumenweg
41	St. Niklaus – Gasenried
45	St. Niklaus – Grächen
33	Gasenried – Schalbettu – Mattsand
46	Rundweg Jungen
40	St. Niklaus – Jungen
36	St. Niklaus – Schwiedernen – Hüttenweg – Topalihütte
38	Jungen – Schalb – Moosalp
39	St. Niklaus – Sparren – Jungtal
35c	Topalihütte – Kastel – Randa
34	St. Niklaus – Jungen – Augstbordpass – Gruben
32	Gasenried – Bordierhütte
35b	Jungen – Jungtal – Wasulicke – Topalihütte



		Ex	perience circular hike	
ition in h	/ min	N°	Name Duration in h	ı/min
	1.00	42	High route to turn-off Furgge	
	1.00		Hannigalp Bergstation – Kapelle – Höhenweg bis Abzweigung Furgge – Stafel – Hannigalp	1.30
lermatt	5.50	43	Grächen Forest and Nature Loop	
	1.30		Option A: with cableway ride down	2.00
	1.45		Hannigalp Bergstation – Stafel – Chrüterubord – Wolfsbord – Z'Seew – Grächen	
	1.55		Option B: without cableway ride up	
	2.00		Trails 9, 11, 17, 20 bis Hannigalp – Stafel – Chrüterubord – Wolfsbord – Z'Seew – Grächen	3.30
	2.15	44	Magic waters hike around Eggeri & Chilcheri	4.00
	2.50			
opalihütte	4.50			
	4.00	Hil	king trails along the waterways (Suonen)	
	4.00	N°	Name Duration in h	۱∕min
	6.30	1	Grächen – Bineri – Riedbach	1.00
uben	7.50	2	Grächen – Drieri – Riedbach	1.10
	5.00	3	Grächen – Chilcheri – Riedbach	1.10
9	6.30	4a	Grächen – Z'Seew – Eggeri – Riedbach	1.45
		5b	Grächen – Z'Seew – Eggeri – Bärgji – Hohtschuggi	1.20

AC		
N°	Name	Duration in h / min
A	Grächen – Egga – Bärgji	0.50
D	Grächen – Gasenried – Schalbettu	0.45

N°	Name Distance	in km
10	Little Family Loop: Dorf – Egga – Z'Seew – Dorf	4.8
41	Grächen – Gspon – Brig	
50	Bikeweg Visp – Zermatt	38.0
43	Moosalp – Embd – Kalpetran	12.9
44	Mattsand – Enduro: Grächen – Gasenried – Mattsand	13.7
45	Grächen Loop: Dorf – Z'Seew – Bärgji – Bina – Dorf	10.3
46	Hannig E-Bike Loop: Hannigalp – Furgge – Wannihorn – Heidnisch Tossu – Stafel – Hannigalp	7.5
31	Flowtrail	5.0

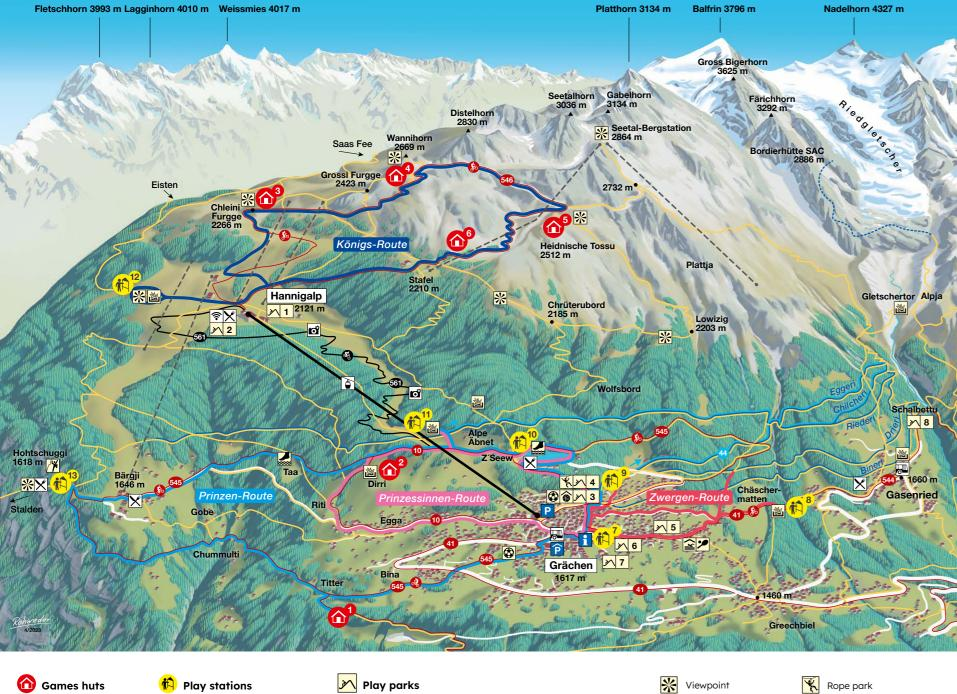
Vita Parcours in Grächen and St. Niklaus

- N° Name Vita Parcours Grächen
- 509 Vita Parcours St. Niklaus

X Destination restaurants				
1 Bärgji Alp	3 Hannigalp family mountain restaurant with indoor playground "Wolkenland"			
2 Hohtschuggen	4 Zum See 5 Restaurant Alpenrösli			

Difficulty levels

- T1 Easy terrain T2 Easy hiking trails **T3** Intermediate mountain hikes T4 Alpine hiking routes
- Hiking trails Bike trails
- Vita Parcours
 Stroller-friendly hiking trails



1 Puzzle 2 Sagaland 3 Coppit (Catch the hat) 4 tiptoi® 5 Hidden object pictures 6 Exit Room

8 Turning stone 9 Butterflies 10 Mountain fauna 11 Humming stone 12 Mountain world 13 Flora

7 Insects

The most important emergency numbers at a glance

Emergency call centre: 144 Fire brigade: 118 Police: 117 Ambulance service: +41 27 955 60 33

Tourist Office Grächen

Dorfplatz 3925 Grächer +41 27 955 60 60 info@graechen.ch

Opening hours and more

1 Hannigalp playground

2 Wolkenland indoor playground

3 Robi's forest play park with rope park

- 4 Indoor rope park
- 5 Toddler playground Heimibodo
- 6 Playground Pfarreigarten
- 7 School playground
- 8 Playground Schalbettu

	Prin King
	King

Adventure-Time

Whether passionate hikers, playful youngsters or water lovers: Grächen offers numerous highlights for the whole family! Bathing fun, treasure hunts, llama trekking, a forest playground, a high-ropes course and much more to enjoy. In Grächen, you can take your pick between an idyllic natural lake, adventurous play parks or breathtaking hiking trails. And you'll get to relax at one of the numerous picnic and barbecue areas. What better place to try new things together? On your hikes, you will get to know the flora and fauna of the region.





Climbing park Tourist Office Grächen 🚡 Fairy Tale Gondola

Kneipp

Marbecue area

Dwarf's route (accessible for strollers and wheelchairs) Princess's route ce's route q's route

Sports hall

1h

1h 30

2h 30

5 ł

More to explore

Alpe Jungen: A ride on the small gondola, picturesque mountain panorama, idvllic mountain lake with picnic area.

alpine flower meadows and local wildlife.

Kneipp gardens at lake Grächen and Taa: soothing and refreshing, fun & play in the water.

Magic waters: Hikes along the Bineri, Drieri, Eggeri and Chilcheri Suonen.

Ravensburger games paths: A games passport as well as a games rucksack with action toys can be obtained from the Tourist Office Grächen after paying a deposit. At each small chalet and station you will find a small safe containing a stamp to mark your games passport.



Best-Time

Outdoor enthusiasts who prefer to spend their holidays on two wheels will love Grächen as the perfect place to enjoy both exciting bike trails and leisurely paths. Follow the signs and enjoy spectacular rides through fragrant Swiss pine or larch forests and over vast alpine meadows! Or you can follow in the footsteps of biking world champions and cruise along dirt and gravel trails. No matter what bike experience you opt for: You will always be rewarded with a phenomenal view of the alps.

Find out more



Tour tips

Flow trail: A five-kilometer downhill adventure for bike enthusiasts of all ages. Narrow gravel flow trails take you down to the valley.

Mattsand Enduro Trail: You skillfully maneuver over challenging, ever-changing terrain - often on narrow singletrails, some with exposure - and enjoy the incomparable view of the Riedgletscher, the Weisshorn and the Zinalrothorn mountains

Grächen Loop: Featuring easy singletrails and wide gravel roads, this short or long tour can be tailored to your needs.

Matterhorn Valley Trail: Demanding in terms of fitness, this route leads from Zermatt past historic buildings in idyllic villages, along the Vispa and grants you a view of the vineyards. In St. Niklaus, you can take the turn-off to Grächen or keep following the route to Visp.

Grächen-Bria: This tour is demanding in terms of fitness and leads you to Stalden on the Mattsand Enduro Route as well as the Matterhorn Valley Trail. Take a breather and enjoy the breathtaking views on the gondola to Gspon. The Gspon Panorama Bike trail takes you to Gibidum Pass and continues over a wide and steep gravel trail to Nanztal valley down to Brig.



Mountain bike guide for Grächen and the surrounding area Find out more



Bike Shop: Sale, rental, maintenance and repairs at ONE Sports

Best-Time Ticket

3-for-2 offer for the return ticket on the Hannigalp cableway.

Level up your Best-Time Ticket to a PLUS Ticket: Upgrade now for only CHF 10.- to include a trip up and down with the Stalden-Staldenried-Gspon cablecar

Hiking-Time

Tour tips

mountain scenery.





The hiking paradise Grächen offers the perfect hiking trail for all mountain enthusiasts. Easy or demanding hikes, interesting themed trails or maybe a mutli-day tour with an overnight stay at a traditional alpine hut? On every route, you will enjoy the view of the wonderful Valais mountainscape while hiking over lush flower meadows and through shady larch forests. With a bit of luck, you might also spot some local fauna.

High route Hannigalp-Saas Fee: Demanding day hike for sure-footed, experienced hikers along the mountain range

through fragrant larch woods with views of the Bietschhorn,

Fletschhorn, Lagginhorn, Weissmies and Balfrin.

spot ibex or chamois on this route.

suspension bridge in the Alps.

and interesting Alpine florg and fauna.









outdoor enthusiasts and nature lovers.

Mountain-Time

Probably the most famous mountain in the Alps, it is on

pretty much every bucket list and is just waiting for you to

conquer it. Only a stone's throw away from Grächen, the

Matterhorn towers its surroundings. Do you want to explore

the unique scenery around the Matterhorn and breathe the

crisp mountain air? You're in luck: the Gornergrat railway will

take you directly to an altitude of 3100 m above sea level.

The Mountain-Time Ticket is the perfect fit for all families,

Find out more

Timetable & prices

Cable car St. Niklaus–Jungen

1 st January – 3 rd January							
06.30	10.00	13.00	16.00	18.00			
4 th Jan	4 th January – 10 th March						
10.00	13.00*	16.00					
11 th Mo	arch – 2 nd	June					
07.00	10.00	13.00	14.30	16.00	18.00		
3 rd Jun	e – 8 th Se	ptember					
06.30	07.00	07.30	08.00	08.30	09.00		
09.30	10.00	10.30	11.00	11.30	13.00		
13.30	14.00	14.30	15.00	15.30	16.00		
16.30	17.00	17.30	18.00	18.30	19.00		
9 th September – 3 rd November							
06.30	08.00	08.30	09.00	09.30	10.00		
10.30	11.00	11.30	13.00	13.30	14.00		
14.30	15.00	15.30	16.00	16.30	17.00		
17.30	18.00						
4 th Nov	4 th November – 1 st December						
06.30	10.00	13.00	16.00	18.00			

Valid from 01.01.2023 - 31.12.2023

Tickets	One way	Return
Adults	CHF 12	24
Children	CHF 6	12

▲ Note: No bike transport possible on descents.

* only on Saturdays and Sundays

Operation may be restricted or suspended due to bad weather conditions or technical maintenance on the installations. Special trips must be booked in advance! A surcharge applies for special trips! Phone: +41 27 956 22 80 Bottom station Jungenbahn. E-Mail: jungenbahn@bluewin.ch

Hannigalp cableway Grächen-Hannigalp

Pre-season: 17 th June – 8 th July		
08.30 - 12.30	13.30 - 16.30	
Summer seaso	n: 9 th July – 13 th August	
08.30 - 17.30		
Fall season: 14 th August – 22 nd October		
08.30 - 12.30	13.30 - 17.30	

Early course Monday and Wednesday at 7.30 AM upon request

- Facts on rates and prices for the Hanniaalp cableway · Children under the age of 6 travel free of charge on the Hannigalp cableway.
- The transport of a two-wheeled companion costs CHF 9.per bike/day and CHF 60.- per bike/summer pass.
- Travelling in groups is even more fun! That's why we offer group and school rates upon request.
- Hey, smart spender! Save up to 50 % with your SBB Half-Fare Card, GA (SwissPass) or Adventure Card. The Junior Travelcard and Children's Co-Travelcard also qualifies you for a discount! The Best-Time and Hiking-Time Tickets entitle vou to a 3-for-2 offer for the return ticket on the Hannigalp cableway.
- Pets welcome: For an extra CHF 5.–, your four-legged friend can explore Hannigalp with you.

For hiking explorers

Summer prices for the Hannigalp cableway

Ascent & descent	Single journey		5 Tickets
Adults	CHF	13	65
Adults (reduced*)	CHF	6.50	32.50
Children (6+)	CHF	6.50	32.50

Ascent & descent	Single journey		5 Tickets
Adults	CHF	26	130
Adults (reduced*)	CHF	13	65
Children (6+)	CHF	13	65

* With SBB Half-Fare Card. GA (SwissPass) or Adventure Card

Children over the age of 6 with a Junior or Children's Co-Travelcard travel free of charge if accompanied by their parents or grandparents. Tip for all outdoor enthusiasts

Hiking-Time Ticket - 3 journeys for the price of 2!

For adventurers on two wheels

Bike pass for the Hannigalp cableway

Bike pass	Half-day t	icket	Day ticket
Adults	CHF	32	40
Adults (reduced*)	CHF	20	24
Children (6+)	CHF	20	24

* With Half-Fare Card, GA (SwissPass) and Adventure Card

Children over the age of 6 with a Junior or Children's Co-Travelcard travel free of charge if accompanied by their parents or grandparents and only have to pay for bike transport (CHF 9.- per bike/day). Tip: Best-Time Ticket - 3 journeys for the price of 2!

For your daily dose of vitamin D

Summer pass for the Hannigalp cableway

Summer pass	pass		incl. bike pass
Adults	CHF	250	310
Adults (reduced*)	CHF	125	185
Children (6+)	CHF	125	185
Children (6+) (reduced**)		free	60

With Half-Fare Card, GA (SwissPass) and Adventure Card

** Holders of a Junior or Children's Co-Travelcard only pay for bike transport

Hiking-Time Ticket

cableway.

Upgrade your Hiking-Time Ticket now for only CHF 10.- to include a trip up and down with the St. Niklaus-Jungen cableway and the Kalpetran-Embd-Schalb adventure cablecar.

Available at the Tourist Office Grächen, Dorfplatz (town square

Overnight stays at Alpine huts

Bordierhütte SAC (2886 m above sea level)

Mid-June – mid-September 2023. Can be reached in about 4 h 30 mins hiking time from Grächen, located at the edge of the Riedgletscher.

Contact: +41 (0)27 956 19 09 | info@bordierhuette.com | bordierhuette.com

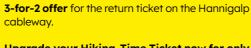
Europahütte (2220 m above sea level)

End of June - mid September 2023. Located above Randa, along the Europaweg Grächen – Zermatt. Contact: +41 (0)27 967 82 47 | europahuette@sunrise.ch | europahuette.ch

Topalihütte (2674 m above sea level)

July - September 2023. Located above St. Niklaus along the Topali-Weisshorn High Route from Jungen to Randa, trail to Turtmannhütte and Barrhorn peak (highest hikeable peak in Europe).

Contact: +41 (0)27 956 21 72 | info@topali.ch | topali.ch







Mountain-Time Ticket The ideal holiday upgrade for outdoor enthusiasts The Mountain-Time Ticket qualifies you for a

30 % discount on a ride on the unique Gornergrat cogwheel train. Public transport included!